
# GLOBAL WATER SUPPLY MIDDLE SCHOOL CURRICULUM



water.org<sup>™</sup>

• Funding for this project was provided by the Open Square Foundation •

# GLOBAL WATER SUPPLY MIDDLE SCHOOL CURRICULUM TABLE OF CONTENTS

# 7.0 (Middle and High School) National Curriculum Alignment

# 8.0 (Middle School) "Global Water Crisis" Mini-Unit

- 8.1 Supporting Materials: Bangladesh
- 8.2 Supporting Materials: Ethiopia
- 8.3 Supporting Materials: India
- 8.4 Supporting Materials: Kenya
- 8.5 Supporting Materials: Honduras
- 8.6 Supporting Assignment: Global Water Crisis Survey Chart
- 8.7 Supporting Assignment: Global Water Crisis "Water Commons Lab"
- 8.8 Supporting Materials: Global Water Crisis Basics Fact Sheet
- 8.9 Supporting Assignment: Global Water Crisis Reading for Comprehension Questions

# 9.0 (Middle and High School) Water-Aware Portfolio Instructions

# 10.0 (Middle School) "Walking for Water" Mini-Unit

- 10.1 Supporting Materials: Water-Aware Fact Sheet
- 10.2 Supporting Assignment: Water-Aware Reading for Comprehension Questions
- 10.3 Supporting Assignment: Water-Aware Word Search and answer key
- 10.4 Supporting Materials: "Women Bear the Weight of Water"
- 10.5 Supporting Assignment: Women Bear the Weight of Water Reading for Comprehension Questions

# :: Middle and High School

:: http://www.education-world.com/national/standards

# **English/Language Arts**

#### **NL-ENG.K-12.1**

Reading for Perspective: Students read a wide range of print and non-print documents to build an understanding of texts, of themselves, and of the cultures of the United States and the world.

#### NL-ENG.K-12.3

Evaluation Strategies: Students apply a wide range of strategies to comprehend, interpret, evaluate, and appreciate texts.

#### **NL-ENG.K-12.4**

Communication Skills: Students adjust their use of spoken, written, and visual language to communicate effectively with a variety of audiences and for different purposes.

# **NL-ENG.K-12.5**

Communication Strategies: Students employ a wide range of strategies as they write and use different writing process elements appropriately to communicate with different audiences for a variety of purposes.

#### NL-ENG.K-12.6

Applying Knowledge: Students apply knowledge of language structure, language conventions, media techniques, figurative language, and genre to create, critique, and discuss print and non-print texts.

# **NL-ENG.K-12.7**

Evaluating Data: Students conduct research on issues and interests by generating ideas and questions, and by posing problems. They gather, evaluate, and synthesize data from a variety of sources to communicate their discoveries in ways that suit their purpose and audience.

#### **NL-ENG.K-12.8**

Developing Research Skills: Students use a variety of technological and information resources to gather and synthesize information and to create and communicate knowledge.

# NL-ENG.K-12.11

**Participating in Society** 

# NL-ENG.K-12.12

Applying Language Skills: Students use spoken, written, and visual language to accomplish their own purposes (e.g., for learning, enjoyment, persuasion, and the exchange of information).

## **Science**

#### NS.9-12.1

Science as Inquiry: Abilities necessary to do scientific inquiry/ Understanding about scientific inquiry

#### NS.9-12.3

Life Science: Populations and ecosystems/ Diversity and adaptations of organisms/ Interdependence of organisms

#### NS.9-12.5

Science and Technology: Abilities of technological design/ Understandings about science and technology

#### NS.9-12.6

Science in Personal and Social Perspectives: Personal health/Populations, resources, and environments/Risks and benefits

#### **Social Sciences**

# Geography

### NSS-G.K-12.1

The World in Spatial Terms: Understand how to use maps and other geographic representations, tools, and technologies to acquire, process, and report information from a spatial perspective.

#### NSS-G.K-12.2

Places and Regions: Understand the physical and human characteristics of places/ Understand that people create regions to interpret Earth's complexity/ Understand how culture and experience influence people's perceptions of places and regions.

# NSS-G.K-12.3

Physical Systems: Understand the physical processes that shape the patterns of Earth's surface/ Understand the characteristics and spatial distribution of ecosystems on Earth's surface.

# NSS-G.K-12.4

Human Systems: Understand the characteristics, distribution, and migration of human populations on Earth's surface/ Understand the characteristics, distribution, and complexity of Earth's cultural mosaics/ Understand the patterns and networks of economic interdependence on Earth's surface/ Understand the processes, patterns, and functions of human settlement/ Understand how the forces of cooperation and conflict among people influence the division and control of Earth's surface.

# NSS-G.K-12.5

Environment and Society: Understand how human actions modify the physical environment/ Understand how physical systems affect human systems/ Understand the changes that occur in the meaning, use, distribution, and importance of resources.

#### NSS-G.K-12.6

Uses of Geography: Understand how to apply geography to interpret the present and plan for the future.

#### Civics

#### NSS-C.9-12.1

Civic Life, Politics, and Government: What is government? Why are government and politics necessary? What purposes should government serve?

#### NSS-C.9-12.4

Other Nations and World Affairs: What is the Relationship of the United States to Other Nations and to World Affairs?/ How is the world organized politically?/ How has the United States influenced other nations and how have other nations influenced American politics and society?

#### NSS-C.9-12.5

Roles of the Citizen: What are the responsibilities of citizens?/ How can citizens take part in civic life?

# NSS-WH.5-12.1

Era 1: The Beginnings of Human Society

# NSS-WH.5-12.2

Era 2: Early Civilizations and the Emergence of Pastoral People

# Technology

#### NT.K-12.1

Basic Technology Operations and Concepts: Students demonstrate a sound understanding of the nature and operation of technology systems/ Students are proficient in the use of technology.

#### NT.K-12.2

Social, Ethical, and Human Issues: Students understand the ethical, cultural, and societal issues related to technology/ Students practice responsible use of technology systems, information, and software/Students develop positive attitudes toward technology uses that support lifelong learning, collaboration, personal pursuits, and productivity.

#### NT.K-12.3

Technology Productivity Tools: Students use technology tools to enhance learning, increase productivity, and promote creativity/ Students use productivity tools to collaborate in constructing technology-enhanced models, prepare publications, and produce other creative works.

#### NT.K-12.4

Technology Communications Tools: Students use telecommunications to collaborate, publish, and interact with peers, experts, and other audiences/ Students use a variety of media and formats to communicate information and ideas effectively to multiple audiences.

# NT.K-12.5

Technology Research Tools: Students use technology to locate, evaluate and collect information from a variety of sources/ Students use technology tools to process data and report results/ Students evaluate and select new information resources and technological innovations based on the appropriateness for specific tasks.

#### **Economics**

#### NSS-EC.9-12.1

Productive Resources: Scarcity

# NSS-EC.9-12.3

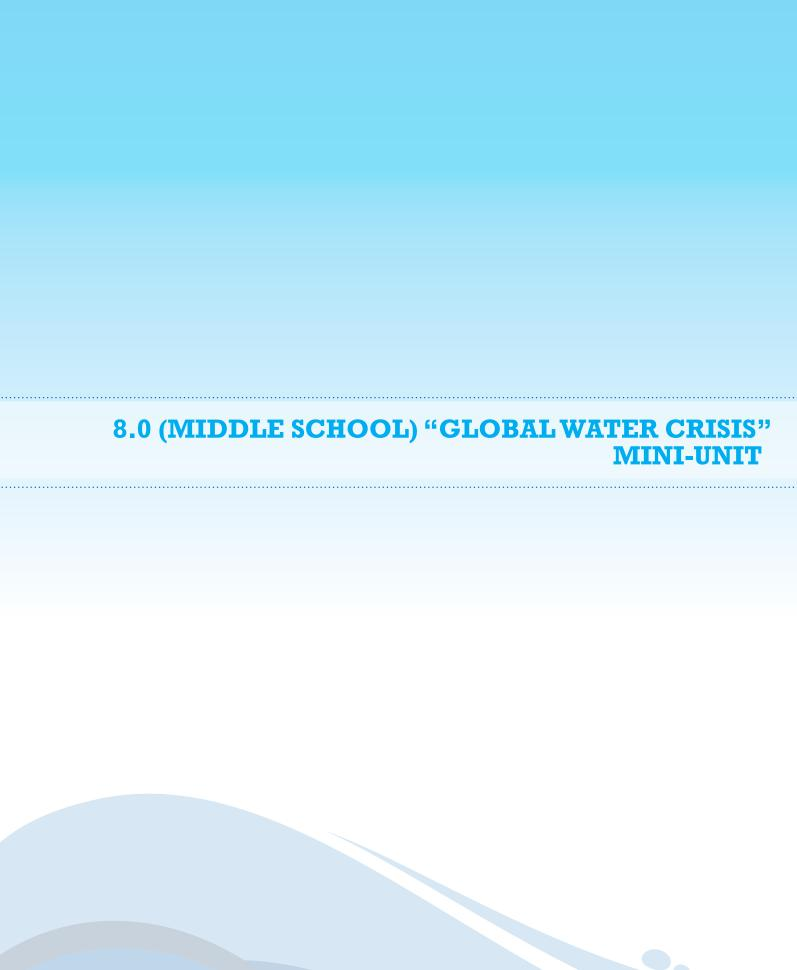
Allocating Goods and Services: Comparing the benefits and costs of different allocation methods in order to choose the method that is most appropriate for some specific problem can result in more effective allocations and a more effective overall allocation system.

# NSS-EC.9-12.4

Positive and Negative Incentives: Acting as consumers, producers, workers, savers, investors, and citizens, people respond to incentives in order to allocate their scarce resources in ways that provide the highest possible returns to them. Responses to incentives are predictable because people usually pursue their self-interest/ Changes in incentives cause people to change their behavior in predictable ways/ Incentives can be monetary or non-monetary.

#### NSS-EC.9-12.6

Gain from Trade: A nation pays for its imports with is exports/When imports are restricted by public policies, consumers pay higher prices and job opportunities and profits in exporting firms decrease



# **National Curriculum Alignment:**

(The following National Curriculum Standards are addressed by completing all of the activities associated with the Global Water Crisis mini-unit. See http://www.educationworld.com/standards/national for a corresponding key to standards)

#### **NL-ENG.K-12.1**

Reading for Perspective: Students read a wide range of print and non-print documents to build an understanding of texts, of themselves, and of the cultures of the United States and the world.

#### **NL-ENG.K-12.3**

Evaluation Strategies: Students apply a wide range of strategies to comprehend, interpret, evaluate, and appreciate texts.

# **NL-ENG.K-12.4**

Communication Skills: Students adjust their use of spoken, written, and visual language to communicate effectively with a variety of audiences and for different purposes.

# **NL-ENG.K-12.5**

Communication Strategies: Students employ a wide range of strategies as they write and use different writing process elements appropriately to communicate with different audiences for a variety of purposes.

# **NL-ENG.K-12.6**

Applying Knowledge: Students apply knowledge of language structure, language conventions, media techniques, figurative language, and genre to create, critique, and discuss print and non-print texts.

# **NL-ENG.K-12.7**

Evaluating Data: Students conduct research on issues and interests by generating ideas and questions, and by posing problems. They gather, evaluate, and synthesize data from a variety of sources to communicate their discoveries in ways that suit their purpose and audience.

#### NS.9-12.6

Science in Personal and Social Perspectives: Personal health/Populations, resources, and environments/Risks and benefits

# NSS-G.K-12.2

Places and Regions: Understand the physical and human characteristics of places/ Understand that people create regions to interpret Earth's complexity/ Understand how culture and experience influence people's perceptions of places and regions.

# NSS-G.K-12.3

Physical Systems: Understand the physical processes that shape the patterns of Earth's surface/ Understand the characteristics and spatial distribution of ecosystems on Earth's surface.

#### NSS-G.K-12.4

Human Systems: Understand the characteristics, distribution, and migration of human populations on Earth's surface/ Understand the characteristics, distribution, and complexity of Earth's cultural mosaics/ Understand the patterns and networks of economic interdependence on Earth's surface/ Understand the processes, patterns, and functions of human settlement/ Understand how the forces of cooperation and conflict among people influence the division and control of Earth's surface.

#### NSS-G.K-12.5

Environment and Society: Understand how human actions modify the physical environment/ Understand how physical systems affect human systems/ Understand the changes that occur in the meaning, use, distribution, and importance of resources.

### NT.K-12.1

Basic Technology Operations and Concepts: Students demonstrate a sound understanding of the nature and operation of technology systems/ Students are proficient in the use of technology.

#### NT.K-12.2

Social, Ethical, and Human Issues: Students understand the ethical, cultural, and societal issues related to technology/ Students practice responsible use of technology systems, information, and software/Students develop positive attitudes toward technology uses that support lifelong learning, collaboration, personal pursuits, and productivity.

# NT.K-12.4

Technology Communications Tools: Students use telecommunications to collaborate, publish, and interact with peers, experts, and other audiences/ Students use a variety of media and formats to communicate information and ideas effectively to multiple audiences.

# NT.K-12.5

Technology Research Tools: Students use technology to locate, evaluate and collect information from a variety of sources/ Students use technology tools to process data and report results/ Students evaluate and select new information resources and technological innovations based on the appropriateness for specific tasks.

- :: Middle School
- :: Global Water Crisis
- :: Level of difficulty and duration:

# **Objective:**

Students will research water crisis conditions for one of the following five countries: Bangladesh, Ethiopia, Honduras, India, or Kenya and record findings on the Global Water Crisis International Comparison Group Activity graphic organizer. Students will then report their findings to the class, who will then record the remaining information for the other four countries on their activity charts.

#### Lesson:

Students will be assigned to research one of the following nations that have received aid from Water.org: Bangladesh, Ethiopia, Honduras, India, or Kenya. Students will individually visit (http://water.org). [Website instructions: From the main page click on world water crisis, then scroll down to the bottom of the page and click on Water Crisis in the Countries [we help], next under the left hand column heading "Where We Work" select the icon for the country you have been assigned to research.] Students will individually complete the activity chart for the country they have been assigned. Students will then work in groups of four or five to organize and present information on the country assigned to their group.

#### **Materials:**

Internet access, Global Water Crisis International Comparison Group Activity graphic organizer, pencils or pens, and presentation materials such as index cards, PowerPoint, or overhead transparencies.

# **Optional Activity:**

Students may work in groups to discuss the major water, health and sanitation issues of their assigned country and make 2-3 recommendations for improvement of water and sanitation conditions.

# **Water-Awareness Portfolio Entry:**

Which one of the four countries that the class reported on would you most like to live in? Which of the countries would you least like to live in? Why?

# Possible discussion question:

Why does more than one-third of the world's population not have access to clean water?

Capital: Dhaka Population: 150,448,339

Median age: 22.5 years Infant mortality: 59.12 deaths/1,000 live births

Below poverty line: 45% Adult literacy: 43.1%

Bangladesh is located in South Asia on the Bay of Bengal between India and Myanmar. It is mostly flat alluvial plain with hills in the southeast. Bangladesh became an independent nation in 1971 when it seceded from West Pakistan.

Each year during the summer monsoon season about one third of Bangladesh floods. These floods often force people from their homes, and hinder the economic development of the country. Preventable diseases, largely the results of poverty and overcrowding, remain highly prevalent and are the main killer of the 72 children out of 1,000 who die before their fifth birthday.

# Water Crisis in Bangladesh

Bangladesh has made commendable progress in supply of safe water to its people. However, gross disparity in coverage exists across the country. Latrine usage is very poor across the country, averaging only 16% in the rural areas. Diarrheal diseases constitute a major health problem in Bangladesh, killing over 100,000 children each year. Thousands of episodes of diarrhea occur in children and adults each day. Diarrheal diseases have close biological and socio-economic links to the problems of malnutrition, poor maternal health, high fertility, and child survival.

In the late 1970s, approximately four million wells were drilled to replace the traditional contaminated surface water sources. The projects made significant headway and mortality due to water-related diseases had declined. However, in 1993, high arsenic concentrations were discovered in the groundwater of several wells in western Bangladesh. Long-term intake of high concentrations of arsenic from drinking water gives rise to a number of health problems, particularly skin disorders. Internal cancers have also been linked with arsenic in drinking water.

Although the arsenic crisis on an individual level is concerning, the more acute impacts are seen on the community as a whole. In Bangladesh, many wells containing arsenic were closed without considering the possible immediate adverse affects of such interventions, particularly the increase in diarrheal illnesses. Once a well is painted red, signifying the water contains arsenic concentrations above the national standard, community members are no longer supposed to use it. However, when a well is closed, the community must seek other sources for drinking water, usually returning to the traditional unprotected water sources such as ponds or ditches, or walking to distant wells that do not contain arsenic. While reducing the effects of chronic arsenic exposure, such practices dramatically increase the risk of acute bacteriological contamination, leading to greater outbreaks of water-related diseases. These diseases especially affect children who are much more vulnerable to diarrheal diseases. The resulting impact of this dilemma has been a spike in child mortality.

# **Urban Crisis**

The size of the urban population is increasing at alarming rates. The poor people from the rural areas continue to migrate to the urban areas in with the hope of being able to earn larger wages to support their families. Many of these people find shelter in the Dhaka's slum communities. These squatter communities are the most densely populated areas in the country. The enormous quantity of people living in such close quarters causes people living in these slums to have some of the worst health in the country. Most people in these slums live on less than US \$2 a day, and many live on less than US \$1 a day. Acute poverty, overcrowding, poor housing, and unhealthy disposal of waste all play major roles in the water and sanitation crisis in the urban areas of Bangladesh.

Ethiopia is a landlocked country in the eastern Horn of Africa. It is slightly less than twice the size of Texas. The average temperature throughout much of the country is about 60° Fahrenheit. However, the northern part of the country along the Sudanese border can be much hotter. There are nearly 80 languages spoken in Ethiopia, but the most common are Amharic, Tigrinya, and Oromigna.

The need for water and sanitation in Ethiopia is severe. Only 22% of the population has access to an improved water supply, and only 13% of the population has access to adequate sanitation services. In rural areas, these numbers drop even further.

# **Water Crisis in Ethiopia**

In rural areas, women and children walk up to six hours to collect water. Most people collect water from shallow, unprotected ponds which they share with animals. Other people collect water from shallow wells. Both these sources are subject to contamination as rain water washes waste from surrounding areas into the source. They then carry the large clay jugs of water back to their villages. These jugs can weigh up to 40 pounds! Often, young children are left home by themselves or with a slightly older sibling while their mother and older siblings collect water and their father works tends to animals or tries to earn money at a job outside the house.

# Drought

In the last 20 years, Ethiopia has experienced recurring droughts followed by food shortages and famines. Poverty is accentuated during the droughts. Staple foods, like cabbage, experience sharp increases in prices, while families find that they must sell their cattle for half what they would get in a non-drought year. Along with limited food supply, during times of drought, water-related diseases are rampant. Surface water sources such as springs and ponds dry up. What limited water sources remain become are heavily contaminated by environmental waste, such as human and animal excreta which is washed in when the limited rains do come. The stagnant water serves as a breeding place for mosquitoes.

In addition to being at risk for contracting diseases through drinking water, there is another risk. In times of drought, it is common for there not to be enough water available to bathe regularly. As a result, community members, especially children, suffer from scabies and eye infections. During these times, in an effort to conserve water, hand washing after defecation or before eating is rarely practiced.

Poverty continues to affect the child mortality rate in Ethiopia. There are many factors that contribute to the high child mortality rate. Diarrheal and water-related diseases are among the principle causes of death in young children. Pneumonia, vaccine-preventable diseases (especially measles), malaria, tuberculosis, and malnutrition are also among the top killers of this age group.



Capital: New Dehli Population: 1,129,866,154

Median age: 24.8 years Infant mortality: 34.61 deaths/1,000 live births

Access to improved water source: 86% Access to improved sanitation: 33%

Below poverty line: 25% Adult literacy: 61%

India boasts the world's second largest population with more than 1 billion people. Its population is more than 3.5 times the size of that of the United States. However, India is only one-third of the physical size of the US.

The population is incredibly diverse. Hindi is the national language, but there are 14 other official languages. India's schools teach 58 languages and its national newspapers are published in 87 languages. The predominant religion is Hindu (81.3%), but 12% of the population is Muslim, and other religions such as Sikhism, Christianity, Buddhism, Jainism, and Zoroastrianism are also practiced. Much of India's art reflects the country's religious ties and includes colorful masks, intricate sculpture, and lively dance. Poverty is a chief concern in India. Although overall poverty in India has decreased in the last 50 years, more than 25% of India's population still lives on less than two dollars a day. There is an ever-widening gap between poor people and those who are better off. Health has also improved in India, however, 34% of India's

children under age five are malnourished, and maternal deaths account for nearly 25% of the world's child-

#### **Water Crisis in India**

birth-related deaths.

India's huge and growing population is putting a severe strain on all of the country's natural resources. Most water sources are contaminated by sewage and agricultural runoff. India has made progress in the supply of safe water to its people, but gross disparity in coverage exists across the country. Although access to drinking water has improved, the World Bank estimates that 21% of communicable diseases in India are related to unsafe water. In India, diarrhea alone causes more than 1,600 deaths daily—the same as if eight 200-person jumbo-jets crashed to the ground each day. Hygiene practices also continue to be a problem in India. Latrine usage is extremely poor in rural areas of the country; only 14% of the rural population has access to a latrine. Hand washing is also very low, increasing the spread of disease. In order to decrease the amount of disease spread through drinking-water, latrine usage and hygiene must be improved simultaneously.



Capital: Nairobi Population: 36,913,721

Median age: 18.6 years Infant mortality: 57.44 deaths/1,000 live births

Access to improved water source: 61% Access to improved sanitation: 43%

Below poverty line: 50% Adult literacy: 85.1%

Kenya is located in East Africa. It borders the Indian Ocean and Somalia on the east, Ethiopia and Sudan on the north, Uganda and Lake Victoria on the west, and Tanzania to the south. Kenya's eastern low plains rise to central highlands bisected by the Great Rift Valley in the west.

Over 50 percent of Kenyans are living below the poverty line. The HIV/AIDS pandemic has compounded the deteriorating health standards and resulted in growing destitution, and unprecedented levels of poverty.

# **Water Crisis in Kenya**

The water crisis in Kenya is disrupting social and economic activities throughout the country. Unfortunately, the current wave of droughts and water shortages in Kenya and the rest of East Africa is only expected to continue.

The water crisis is due not only to the wave of droughts, but also to poor management of the water supply, under-investment, unfair allocation of water, rampant deforestation, pollution of water supplies by untreated sewage, and a huge population explosion (thirty-fold increase since 1900).

Kenya is limited by an annual renewable fresh water supply of only 647 cubic meters per capita, and is classified as a water scarce country. Only 61percent of the rural population has access to an improved drinking water source, and the time-intensive pursuit of water collection often prevents women from taking up income generating activities, or in the case of girls, prevents them from attending school.

# **Nyanza Province**

Much of Nyanza Province, where Water.org is working, is semi-arid and is subject to severe drought. Most people obtain their drinking water from Lake Victoria, seasonal rivers and streams, and hand-dug wells, all of which are contaminated sources. Women and children walk up to six kilometers each day to haul water, a task that takes up to three hours. Water is not only contaminated at its source but also from the way it is transported and stored. Few households boil their water.



Capital: Tegucigalpa Median age: 19.7 years

Access to improved water source:87%

Below poverty line: 53%

Population: 7,483,763

Infant mortality: 25.21 deaths/1,000 live births

Access to improved sanitation: 69%

Adult literacy: 80%

Honduras is the knee of Central America, bordered to the south by Nicaragua and El Salvador and to the west by Guatemala. In the rural regions, nearly 63% of the population is considered extremely poor, living on less than a dollar a day.

Families often work as subsistence farmers—growing only what they can use to feed their own families, and leaving very little money for other purchases.

# **Water Crisis in Honduras**

In 1998 Honduras was devastated by Hurricane Mitch. The tiny country was the hardest hit by Mitch's rampage. Mitch was followed by three days of rain that caused landslides and floods, burying towns and killing thousands of people. Many of the rural communities were devastated. The hurricane caused \$58 million in damages and left 75% of the country without safe drinking water.

Reconstruction efforts are continuing. However, until they are complete, in these areas families are forced to rely on contaminated water supplies, and the prevalence of waterborne diseases like cholera is increasing. Mosquitoes that carry malaria and dengue fever are also a problem.

Beyond the issues of health, poor access to water supplies causes overall development to stagnate. Many women and children in the rural areas of Honduras spend up to six hours each day simply fetching water and carrying it home on their heads.

# GLOBAL WATER CRISIS SURVEY-GROUP ACTIVITY CHART

Information	India	Ethiopia	Kenya	Bangladesh	Honduras
Description of physical location/ geography					
Description of water crisis					
Relevant statistical information					
Problems specific to the country/ region					
Recommendations					

# GLOBAL WATER CRISIS "WATER COMMONS" LAB

Most of the world's valuable resources, water included, are treated as "commons" where individuals, corporations and governments have the right to freely consume them and return their wastes. A "tragedy of the water commons" occurs when one person's/institution's wastes affects another person's/institution's access to safe, clean drinking water.

# **Pre-Activity Questions:**

- 1:: Where does the tap water in your home come from?
- 2:: Where does your family's used water go?
- 3:: What possible pollutants may enter the water "commons" from your home?

#### **Materials:**

- One aluminum pie pan per group
- Regular M&M's
- Peanut M&M's
- One spoon for each person
- One plastic/paper cup for each person

# Procedure:

- 1. Your group will start at the first station in the river (upstream). Put 100 regular M&M's in the pie pan. These represent the clean water from the river.
- 2. All group members must close their eyes or wear blindfolds. The teacher will carefully time the collection of "water" within a 30-second time frame.
- 3. Using the spoon as your pail, collect as many M&M's as you can, keeping your eyes closed (no cheaters!), and place them in the cup.
- 4. After the 30 seconds is up, count how many M&M's are left in the pan. Once this number is counted, subtract it from 100, and put that number of peanut M&Ms in the pan. The peanut M&M's will represent the polluted water. Record the information in the chart.
- 5. Repeat steps 2-4 for each station in the river, or until no "water" is left.

Station	Clean Water	Polluted Water
1		
2		
3		
4		
5		
6		

ons:	low many stations did your group make it through before the resource ran out?
	ow many stations did your group make it through before the resource fail out:
2:: ŀ	How does the pollution from the stations upstream affect stations located downstream
	What was the ratio of clean water to polluted water for each station? (Ratio = number oregular M&M's to number of peanut M&M's)
4:: V	What is meant by the phrase, "We all live downstream"?
	Research existing protections for freshwater sources at the local, national and interna-

# GLOBAL WATER CRISIS BASIC FACTS SHEET

- Less than 1% of the world's fresh water (or about 0.007% of all water on earth) is readily accessible for direct human use.
- A person can live weeks without food, but only about three days without water.
- The interventions with the greatest impact on national development and public health are the provision of safe drinking water and the proper disposal of human waste.
- Water-related diseases are one of the leading causes of disease and death in the world. At any given time, half of the world's hospital beds are occupied by patients suffering from a water-related disease.
- Close to half of all people in developing countries suffer from a health problem caused by water and sanitation deficits.
- 2.6 billion people in the world lack access to proper sanitation resources.
- A person needs 4 to 5 gallons of water per day to survive.
- The average American individual uses 100 to 176 gallons of water each day.
- The average African family uses about 5 gallons of water each day.
- Millions of women and children spend several hours a day collecting water from distant, often polluted sources.
- Water systems fail at a rate of 50% or higher.
- Every \$1 spent on water and sanitation creates on average another \$8 in costs averted and productivity gained.
- Almost two in three people lacking access to clean water live on less \$2 a day.
- Poor people who are likely to live in slum areas often pay 5-10 times more for per liter of water than wealthy people living in the same city.
- Every 15 seconds, a child dies from a water-related disease.
- At any given time, half of the world's hospital beds are occupied by patients suffering from a water-related disease.
- 1.8 million children die each year from diarrhea 4,900 deaths each day.
- Human health improvements are influenced not only by the use of clean water, but also by personal hygiene habits and the use of sanitation facilities.

# **Reading for Comprehension Questions**

- 1:: Approximately how many people on the planet lack access to a safe supply of drinking water?
- 2:: At about what percentage rate do water system projects fail?
- 3:: What crisis claims more lives than any war?
- 4:: How much water does a person need each day to survive?
- 5:: What is the average amount of gallons of water used per day by an American individual?
- 6:: What is the average amount of gallons of water used per day by an African family?
- 7:: Worldwide, how many children die from water-related diseases each day?
- 8:: Which interventions have the greatest overall impact on national development and public health?
- 9:: What percent of the world's fresh water is readily accessible for direct human use?
- 10:: How much more are poor people living in slum areas likely to pay for water than wealthy people living in the same city.

# **Answers**:

1:: 2.6 billion

2:: 50%

3:: Water-related diseases

4:: 4 to 5 gallons

5:: 100 to 176 gallons

6:: 5 gallons

7:: 4,900

8:: providing safe drinking water and properly disposing of human waste

9:: less than 1%

10:: 5-10 times more

# 9.0 (MIDDLE AND HIGH SCHOOL) WATER-AWARE PORTFOLIO INSTRUCTIONS

# WATER-AWARENESS PORTFOLIO INSTRUCTIONS

A portfolio is a record demonstrating what students learn over an extended period of time for a specific unit such as a "global water crisis" unit or "water-awareness" unit. The introduction of a water portfolio is an effective technique teachers can use to interface water curriculum with ongoing assignments and activities in any subject including economics, geography, biology, language arts, social studies, and environmental science.

- The participation and completion of a global water crisis or water-awareness portfolio will give students access to knowledge and awareness of current water conditions in developing nations, an increased awareness of the need for conservation practices and the value of water as a shared global resource.
- Students who are involved in creating the portfolio gain valuable experience in setting their own goals
  and standards of excellence. The process of creating many entries over time gives students a sense of
  ownership and control over their own learning.
- Portfolios that have depth, duration, and complexity will challenge students and motivate them towards
  construction of knowledge. They will acquire problem-solving, planning, and self- evaluation skills. Students will process and generalize information to make predictions about, and generate solutions for, the
  global water crisis. The written components of a portfolio also strengthen reading comprehension and
  writing skills that benefit students in standardized testing conditions.

# Materials needed:

A three-ring notebook or a folder with pockets Instructor prompts (see sample portfolio entry prompts below)

A portfolio may include a variety of written assignments: journal entries, poetic responses to a piece of art or journalism, letters, essays, reports, stories, timelines, creative writing, book summaries, article summaries and/or WebQuests.

Non-written entries may include: drawings, original artwork, photos, brochures, maps, charts, computer-generated graphics, maps and/or illustrations, etc. Students should demonstrate correct grammar, punctuation, spelling, and vocabulary usage in all entries.

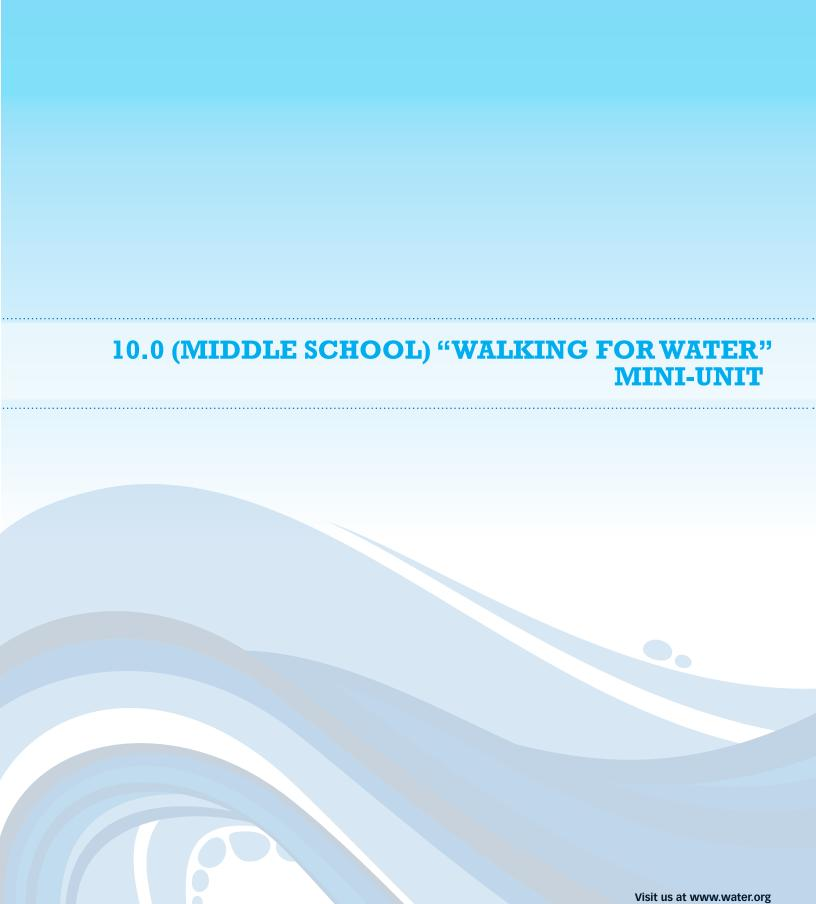
# Sample prompts for a water-awareness portfolio:

Students will visit a broad collection of websites to raise water awareness. Students will create a chart and briefly describe water crisis information found of each of the following websites:

National Geographic: (http://www.nationalgeographic.com) Environmental Protection Agency: (http://www.epa.gov)

American Museum of Natural History: (http://www.amnh.org)
Discovery Education: (http://www.discoveryeducation.com)

- Students will create a proposal to convince the U.S. Congress to take a more active role in assisting developing nations with water and sanitation infrastructures.
- Students will write a letter to inspire and challenge family members to conserve water. Students will read the letter to their family and discuss family reactions the next day in class.
- Students will visit (http://www.water.org) and create a Venn Diagram comparing water and sanitation conditions in two of the five following countries: Bangladesh, Ethiopia, Honduras, India, Kenya.
- Students will read the article "Dangerous Waters" by Sharon P. Nappier, Robert S. Lawrence, and Kellogg
  J. Schwab. Students will identify and describe five infectious pathogens posing serious threats to
  freshwater sources around the world. Students may research images of infectious pathogens and
  create visual representations of pathogens such as Norovirus, Plasmodium, Giardia, E. coli, and
  Cryptosporidium parvum.
- Students will create a timeline that demonstrates the evolution of significant water and sanitation inventions and discoveries since the time of Roman aquifers through the present.
- Students will read the document "Early History of Water Sanitation Technology" and create an invention to assist with the collection, distribution, sanitation or any other aspect of the global water crisis.
- Students will analyze a variety of economic plans to assist water-deprived third-world nations. Students will visit (http://www.water.org) to research micro-finance example: WaterCredit and other sources to research oil-for-water programs.



# **National Curriculum Alignment:**

(The following National Curriculum Standards are addressed by completing all of the activities associated with the Walking for Water mini-unit. See http://www.educationworld.com/standards/national for a corresponding key to standards.)

# **English Grades 6-12**

# NL-ENG.K-12.1

Reading for Perspective: Students read a wide range of print and non-print documents to build an understanding of texts, of themselves, and of the cultures of the United States and the world.

# **NL-ENG.K-12.3**

Evaluation Strategies: Students apply a wide range of strategies to comprehend, interpret, evaluate, and appreciate texts.

# **NL-ENG.K-12.4**

Communication Skills: Students adjust their use of spoken, written, and visual language to communicate effectively with a variety of audiences and for different purposes.

# **NL-ENG.K-12.5**

Communication Strategies: Students employ a wide range of strategies as they write and use different writing process elements appropriately to communicate with different audiences for a variety of purposes.

# Science Grades 6 - 12

# NS.9-12.3

Life Science: Populations and ecosystems/ Diversity and adaptations of organisms/ Interdependence of organisms

#### NS.9-12.6

Science in Personal and Social Perspectives: Personal health/Populations, resources, and environments/Risks and benefits

#### **Social Sciences Grades 6-12**

# **Geography Grades K - 12**

# NSS-G.K-12.2

Places and Regions: Understand the physical and human characteristics of places/ Understand that people create regions to interpret Earth's complexity/ Understand how culture and experience influence people's perceptions of places and regions.

### NSS-G.K-12.3

Physical Systems: Understand the physical processes that shape the patterns of Earth's surface/ Understand the characteristics and spatial distribution of ecosystems on Earth's surface.

#### NSS-G.K-12.4

Human Systems: Understand the characteristics, distribution, and migration of human populations on Earth's surface/ Understand the characteristics, distribution, and complexity of Earth's cultural mosaics/ Understand the patterns and networks of economic interdependence on Earth's surface/ Understand the processes, patterns, and functions of human settlement/ Understand how the forces of cooperation and conflict among people influence the division and control of Earth's surface.

# NSS-G.K-12.5

Environment and Society: Understand how human actions modify the physical environment/ Understand how physical systems affect human systems/ Understand the changes that occur in the meaning, use, distribution, and importance of resources.

:: Middle School:

:: "Walking for Water"

:: Level of difficulty and duration:



#### Pre-activities:

Distribute materials on "Women Bear the Weight of Water" and/or Kenya, Honduras and Ethiopia materials. Students will answer "Women Bear the Weight of Water" Reading for Comprehension Questions. Students will discuss facts relating to the difficulty and sociological implications of the unavailability of water in each of the above regions. Review statistical information regarding average distances travelled for water. Form a hypothesis about the difficulty level of performing the task of carrying a gallon of water ½ mile. Objective: Students will compare their own experiences with the availability of water to those in third world countries.

### Lesson:

Students will be asked to fill gallon containers with water and walk the distance of ½- mile. Materials: Students will bring in clean, empty plastic gallon jugs from home. The instructor will pre-determine a route of ½ mile around the school campus and should inform the administration about the activity in advance.

#### **Post Activities:**

Students will discuss their experiences as a group. Are students better able to empathize with third world conditions after the activity? Why or why not? Were student's earlier predictions about difficulty level accurate? Review statistics regarding gallons needed and miles carried by people living in Africa and South America as documented in "Bearing the Weight of Water" and/or Kenya, Honduras and Ethiopia materials. Optional Post-Activities: Have students try to lift a two or three gallons of water at a time. (Be careful, because water weighs a lot!) Explain to students that many people in other parts of the world do not have access to running tap water or to wells. People (most often women) in other parts of the world carry as much as twelve gallons of water on their heads very long distances to meet the needs of their families.

# **Water Portfolio Entry:**

Women in many areas of the world must carry large amounts of water long distances to provide the basic needs of their families. What other tasks might these women be doing if they did not have to spend so many hours (sometimes as much as 20 hours per week) carrying water? What could you do with 20 extra hours per week?

# WATER-AWARE FACT SHEET

In many regions of the world, fresh water, both groundwater and surface water, is being used faster than it can be replaced. Already about one-third of the world's population lives in countries suffering from moderate-to-high water stress, according to the most recent Global Environment Outlook (GEO-3) report. Water stress is defined as areas where water consumption is more than 10% of renewable freshwater resources. The GEO-3 scientists project that more than half the people in the world could be living in severely water-stressed areas by 2032.

A lack of safe drinking water brings an added burden of illness to families already living in poverty. Infectious waterborne diseases such as diarrhea, typhoid, and cholera are responsible for 80% of illnesses and deaths in the developing world, many of them children. Worldwide, approximately 15 million children a year die from a waterborne disease or related illness.

The amount of water a person needs can vary; obviously, a person doing manual labor in the tropics will need more water than someone sitting at a computer in a temperate zone. The World Health Organization (WHO) suggests 0.5 to 1 gallon a day for drinking, and another 1 gallon for cooking and food preparation as the bare minimum for survival. However, the minimum quantity of water recommended by the U.S. Agency for International Development for household and urban use is close to 26.4 gallons per person per day.

Some two million tons of waste per day are disposed of in open freshwater sources, including industrial wastes, agricultural wastes, human waste and chemicals. World Watch Institute, for example, estimates that every minute, 300,000 gallons of raw sewage are dumped into the Ganges River, the primary source of water for many Indians.

In all of Asia, only about 35 percent of the wastewater is treated, and about 14 percent is treated in Latin America. **A minimal percentage of treatment has been reported to be treated in Africa**. Even in industrialized countries, sewage is not universally treated, according to UNEP (United Nations Environment Program).

Freshwater resources are being further squandered due to pollution and the way in which we use water. Agriculture accounts for an unbelievable 80% of world water consumption, and an estimated 60% of the water used for irrigation is wasted, lost to leaky canals, evaporation, and mismanagement. Fertilizer and pesticide residues from farming also contribute to contamination of fresh water resources. Large cities waste their share of water too due to leaky systems.

Conserving and managing freshwater resources is politically and socially difficult; many rivers, lakes, and underground aquifers cross national boundaries and are often be shared by several countries, all with differing laws and beliefs about rights to use and ownership.

"This crisis is one of water governance, essentially caused by the ways in which we mismanage water," conclude the authors of the UN's World Water Development Report issued in March of 2007. According to Brian Morris, principal hydro-geologist at the British Geological Survey, "What is needed is pragmatic management such as increasing public and government awareness, properly resourcing the agencies that manage groundwater, supporting community management, and encouraging the use of incentives and disincentives particularly in poorer countries and rural areas. It is vital we give groundwater value like any other scarce resource".

Source: UN Highlights World Water Crisis (2007): (http://news.nationalgeographic.com)

# "Water-Aware Fact Sheet" Reading for Comprehension Questions

1:: According to the most recent Global Environment Outlook report what percent of the world's population lives in countries suffering from moderate-to-high water stress?
2:: Which three infectious waterborne diseases are responsible for 80% of illnesses and deaths in the developing world?
a) b) c)
3:: Worldwide, approximately how many tons of waste is deposited into freshwater sources each day?
4:: What four factors help explain the extensive loss of water in many agricultural practices?
a) b)
c) d)
5:: Which two types of agricultural run-off residues contribute to the contamination of freshwater resources?
a) b)
6:: What factors make conserving and managing freshwater resources difficult?
7:: Develop three recommendations or strategies for private citizens and/or government agencies to better protect freshwater as a scarce resource:
a) b)
c)

# WATER-AWARE FACT WORD SEARCH

AIAHI R R G A TN R Α Α W Α R N Ε S W S Τ Н Τ Y Р Н O D P Α C  $\mathbf{O}$ P V 0 G F 0 I Н U R F C S G N S Ε C Α I D S Ε P Ī Α Α C D 0 S K R R F O W Α V N Т Т C R Α N S Т R R G C R Н Ε Н S U R Α 0 В R Τ 0 Н W U W Α C L 0 N E F Ε Α Α S 0 P V R Τ G R W R N S D K Н Т Ε W ER C В Α Н Α R Ν Т

Africa bathe crisis irrigation typhoid agriculture cholera disease pollution Asia conserve drink poverty

awareness cook groundwaater sewage

# **Water-Aware Fact Word Search**

Τ	Α		A	Н		R	R		G	Α	Τ	l	O	N
D	Α	I	L	R	Α	A	W	Α	R	Ε	N	Ε	S	S
Α	W	S	T	Н	T	Υ	Р	Н	Ο	l	D	Р	R	Α
Ο	Р	V	0	C		O		Н	U	F	R	G	Р	Ε
Α	L	D		I	C		S	G	Ν	S	Ε	C	L	G
A	S	I	A	Т	A	С	Ε	P	D	C	0	O	K	l
Н	S	S	K	R	F	R	Υ	0	W	Α	V	Ν	G	D
Τ	Α	Ε	Т	C	R	Т		L	Α	I	N	S	S	Α
Τ	Α	A	G	R	1	C	U	L	Т	U	R	E	U	С
Т	Α	S	R	I	С	Н		U	Ε	Н	С	R	Т	Т
R	D	E		S	A	O	В	Τ	R	O	U	V	Α	Н
W	U	W	Α	I	С	L	O		V	Ε	N	E	O	Ε
Ο	K	Α	Α	S	0	Ε	P	0	V	Ε	R	Т	Y	0
Υ	L	G	R	W	D	R	I	N	K		S	Н	R	Τ
Ε	W	E	R	C	B	A	T	Н	E	Α		R	0	N

Africa bathe crisis irrigation typhoid agriculture cholera disease pollution Asia conserve drink poverty

awareness cook groundwaater sewage

# WOMEN BEAR THE WEIGHT OF WATER

In the developed world, humans do not have to carry the water we use on a daily basis. If we did, it's safe to assume we'd use a lot less than we do. The **average American individual uses 100 to 176 gallons of water at home each day.** The weight of that water is about 836 to 1400 pounds. Imagine if your family had to work together every day to transport over 800 pounds of water into your home! For people living in many third world countries, distance from a clean water source is a critical factor. In particular, it affects the lives of women. Collecting water in third world countries is rarely a family activity. It is a task largely designated to women and young girls. **Because women are also responsible for the care of young infants and children**, girls begin carrying a small version of a water jug as early as 2 years old.

In some places in sub-Saharan Africa, for instance, **women can spend between 15 and 17 hours each week collecting water**. In times of drought, it can sometimes take even longer. Adequate water supply and good health are tightly linked, and the need to carry water long distances limits the amount women can bring to their families.

The dangers are not over even once water has been brought back home to the family. Water is often contaminated with microorganisms that cause diarrhea, typhoid, and cholera. These diseases are responsible for approximately 80 percent of all illnesses and deaths in the developing world, many of them children. In fact, one child dies every eight seconds from a waterborne disease; approximately 15 million children a year.

Women and female children who have to travel to collect water pay a high cost. Less time is available for caring for children, preparing food, or pursuing income-generating activities. In some regions women and girls must travel through unsafe areas and are vulnerable to attack. Families, in many cases, must forego sending their daughters to school, perpetuating the vicious cycle of illiteracy and poverty.

**Sources:** (http://www.amnh.org/exhibitions/water) (http://news.nationalgeographic.com)

# "Women Bear the Weight of Water" Reading for Comprehension Questions

- 1::|Why do people in developed countries not have to worry about collecting their own water for daily use?
- 2:: Approximately how much water does the average North American family use per day?
- 3:: What is the most likely explanation for why women and girls in third world settings are disproportionately burdened with the task of finding and collecting water for their families?
- 4:: In what ways are adequate water supply and good health likely to be linked?
- 5:: What are the "costs" associated with women and girls collecting water as a daily ritual.

#### Possible answers:

- 1:: Infrastructures such as water treatment systems, pipelines and taps have been put into place to create safe and accessible water.
- 2:: Between 100 to 176 gallons of water
- 3:: Answers will vary. (Men may have other jobs to support the family. It is a tradition...[it has always been done that way]. Women and girls are the only family members available to do the work, etc.)
- 4:: Humans need safe drinking water to survive. Many diseases are linked to polluted and otherwise contaminated water sources.
- 5:: Less time is available for other activities necessary for survival or generating additional income. The personal safety of the women and children who travel may be at risk. Girls are not available to attend school, perpetuating a cycle of illiteracy and poverty.

# **ABOUT WATER.ORG**

Water.org is a non-profit organization whose founders have transformed hundreds of communities in Africa, South Asia and Latin America by providing access to safe water and sanitation. Founded by Matt Damon and Gary White, Water.org works with local partners to deliver innovative solutions for long-term success. Its microfinance-based WaterCredit Initiative is pioneering sustainable giving in the sector. Water.org's life-saving work is made possible by the support of its donors, including the Open Square Foundation, the Pepsico Foundation, OnexOne and the Michael & Susan Dell Foundation. To learn more visit www.water.org.



